

Boulder City Conservation Easement (BCCE) Management

August 10, 2010

John Brekke



- History
- Purpose
- Property Overview
- Management
- New Projects



 Boulder City purchased 107,000 acres from Colorado River Commission in 1979



- Boulder City purchased 107,000 acres from Colorado River Commission in 1979
- Clark County purchased an easement in 1995



- Boulder City purchased 107,000 acres from Colorado River Commission in 1979
- Clark County purchased an easement in 1995
 - ~85,000 acres



- Boulder City purchased 107,000 acres from Colorado River Commission in 1979
- Clark County purchased an easement in 1995
 - ~85,000 acres
 - \$300,000 to Boulder City



- Boulder City purchased 107,000 acres from Colorado River Commission in 1979
- Clark County purchased an easement in 1995
 - ~85,000 acres
 - \$300,000 to Boulder City
 - 50 year term (until 2045)



- History
- Purpose
- Property Overview
- Management
- New Projects



Compliance with the MSHCP





- Compliance with the MSHCP
- To mitigate for "Take" by developers in Clark County





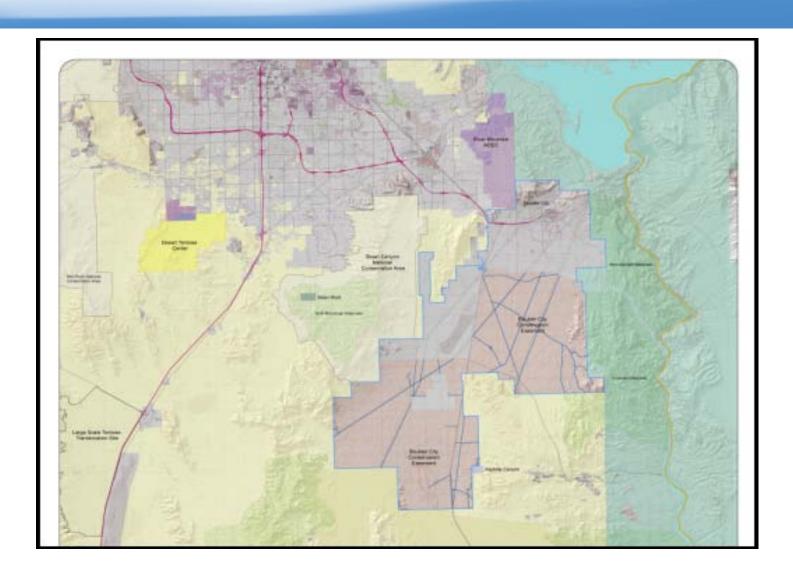
- Compliance with the MSHCP
 - To mitigate for "take" by developers in Clark County
- "Natural Resources Value"





- History
- Purpose
- Property Overview
- Management
- New Projects





Located on ~85,000 acres in Eldorado Valley

- Located on ~85,000 acres in Eldorado Valley
- Mojave Desert Scrub (creosote bursage and some blackbrush)
 - Some desert washes

- Located on ~85,000 acres in Eldorado Valley
- Mojave Desert Scrub (creosote bursage and some blackbrush)
 - Some desert washes
- The Energy Development area is not part of the BCCE

52 Right-of-Way Grants on the BCCE



- 52 Right-of-Way Grants on the BCCE
 - 36 utility

- 52 Right-of-Way Grants on the BCCE
 - 36 utility
 - 25 perpetual (utility)

- 52 Right-of-Way Grants on the BCCE
 - 36 utility
 - 25 perpetual (utility)
 - Five expired-closed-withdrawn (utility)

- 52 Right-of-Way Grants on the BCCE
 - 36 utility
 - 25 perpetual (utility)
 - Five expired-closed-withdrawn (utility)
 - Six renewable

- 52 Right-of-Way Grants on the BCCE
 - 36 utility
 - 25 perpetual (utility)
 - Five expired-closed-withdrawn (utility)
 - Six renewable
 - 16 other

- 52 Right-of-Way Grants on the BCCE
 - 36 utility
 - 25 perpetual (utility)
 - Five expired-closed-withdrawn (utility)
 - Six renewable
 - 16 other
- Corridors issues
 - ~15,000 acres of disputed corridors

- 52 Right-of-Way Grants on the BCCE
 - 36 utility
 - 25 perpetual (utility)
 - Five expired-closed-withdrawn (utility)
 - Six renewable
 - 16 other
- Corridors issues
 - ~15,000 acres of disputed corridors
 - Working towards resolution through the Department of Interior's Administrative Appeals process



- History
- Purpose
- Property Overview
- Management
- New Projects

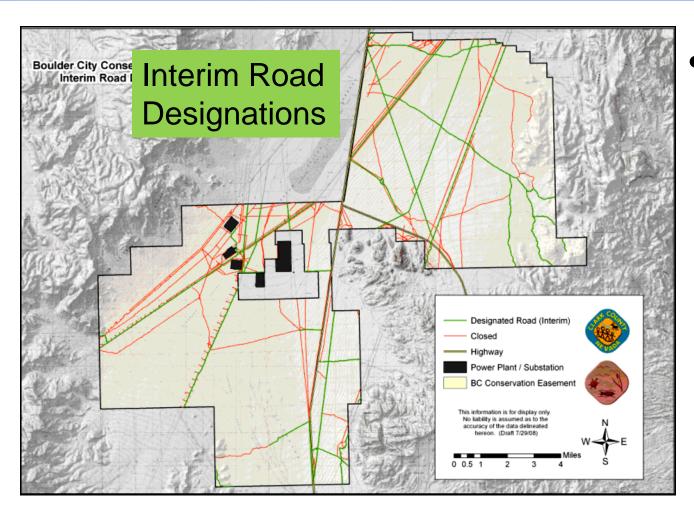
Promote Conservation Activities

- Promote Conservation Activities
- Provide law enforcement

- Promote Conservation Activities
- Provide law enforcement
 - Currently contracted to Boulder City Police
 Department

- Promote Conservation Activities
- Provide law enforcement
 - Currently contracted to Boulder City Police
 Department
 - First objective is to inform and educate

- Promote conservation activities
- Provide law enforcement
 - Currently contracted to Boulder City Police
 Department
 - First objective is to inform and educate
 - Second objective is to cite when necessary



Finalize road designations



Update and implement Management Plan





- Update and implement Management Plan
- Restore damaged areas





- Update and implement Management Plan
- Restore damaged areas
- Create "best practices" for restoration





Maintain signage

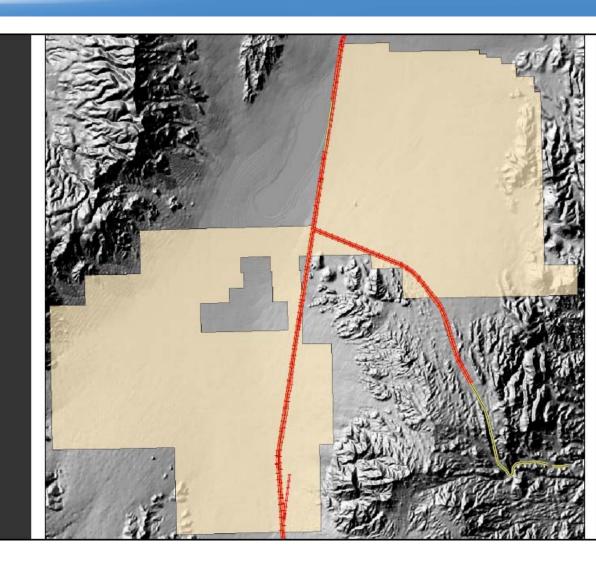








- Monitor desert tortoise fencing
 - NDOT Right of Ways



- Monitor desert tortoise fencing
 - NDOT Right of Ways
- Plan for desert tortoise guards





- History
- Purpose
- Property Overview
- Management
- New Projects



Implement pilot desert tortoise and vegetation monitoring project





Implement pilot desert tortoise and vegetation monitoring project

Implement the "best practices" for utilities and

other disturbances





Implement pilot desert tortoise and vegetation monitoring project

Implement the "best practices" for utilities and

other disturbances

Update brochure





Develop signage/damage database



- Develop signage/damage database
- Installation of:
 - Signs in Boulder City and outside of easement to educate public



- Develop signage/damage database
- Installation of:
 - Signs in Boulder City and outside of easement to educate public
 - Jersey walls or other similar vehicle barriers between roads



- Develop signage/damage database
- Installation of:
 - Signs in Boulder City and outside of easement to educate public
 - Jersey walls or other similar vehicle barriers between roads
 - Tortoise Guards



